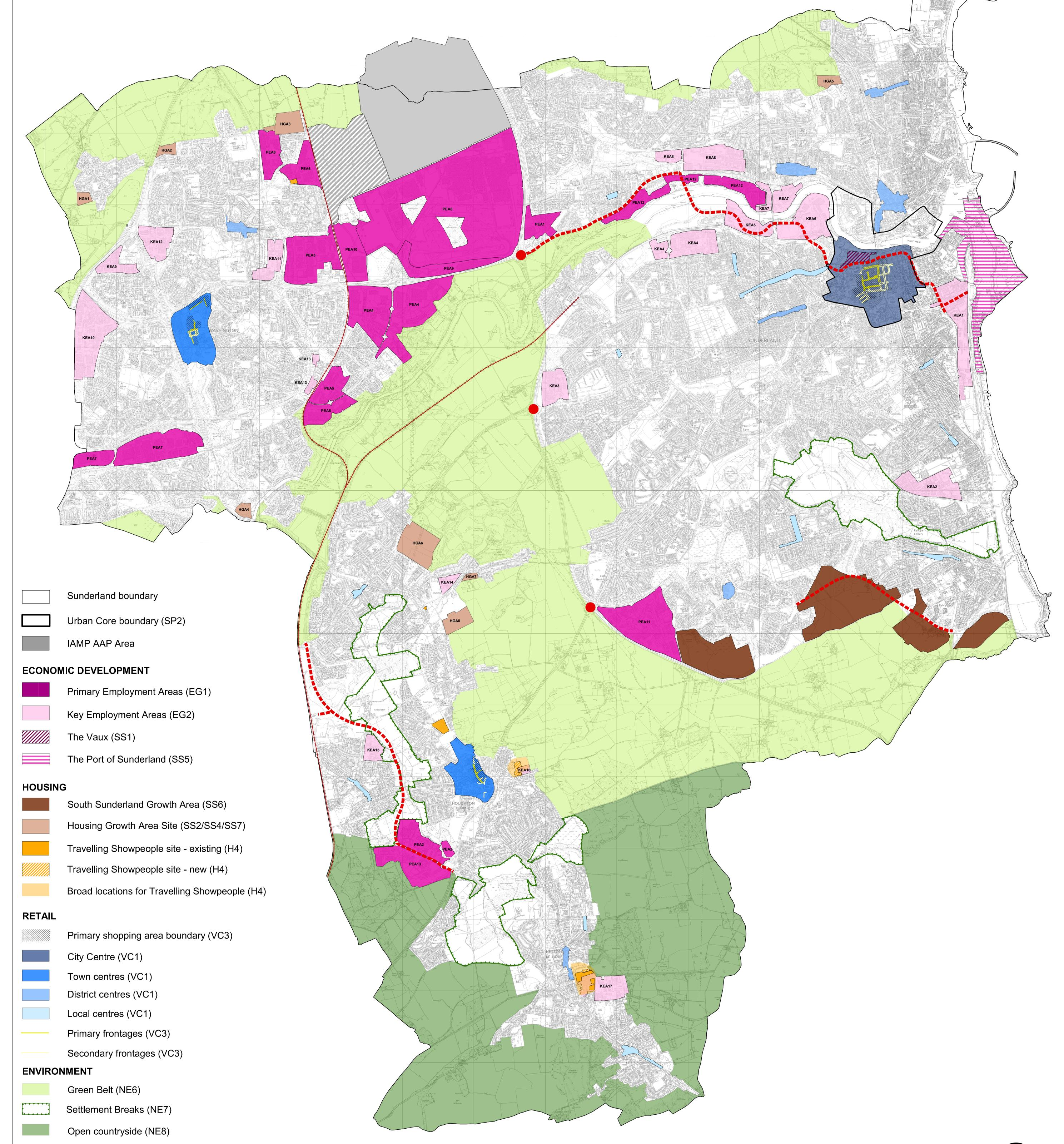

Main Modifications - Core Strategy and Development Plan 2015 - 2033

Policies Map






















TRANSPORT

Highway schemes (SP10)

- Safeguarded railway alignments (SP10)
 - A19 Junction improvements (SP10)



This map is based upon Ordnance Survey material with the permission of Ordnance Survey on behalf of the Controller of Her Majesty's Stationery Office © Crown Copyright. Unauthorised reproduction infringes Crown Copyright and may lead to prosecution or civil proceedings. Sunderland City Council 100018385. Published 2019.